BUCKROE BOARDWALK

Repairs, Renovation, & Extension
11 December 2019

PUBLIC FEEDBACK & NEXT STEPS

OVERVIEW

- Scope & Overall Plan
- Public Feedback Findings
- Previous Council Direction
- Next Steps
- Questions

ORIGINAL SCOPE

- Repair items identified by Hampton Public Works
- Evaluate structural integrity of seawall
- Repairs to seawall, boardwalk, and masonry planters
- Extend boardwalk south to James T. Wilson Fishing Pier
- Provide ADA accessible design improvements
- Provide increased seating options along boardwalk
- Evaluate lighting
- Design to reduce sand buildup on boardwalk
- Identify planting opportunities & low-maintenance plantings
- Evaluate option for removing existing seawall and building raised boardwalk

& PUBLIC OUTREACH

September 11: City Council Briefing

October 11: Community Meeting & Survey (100+ attendees)

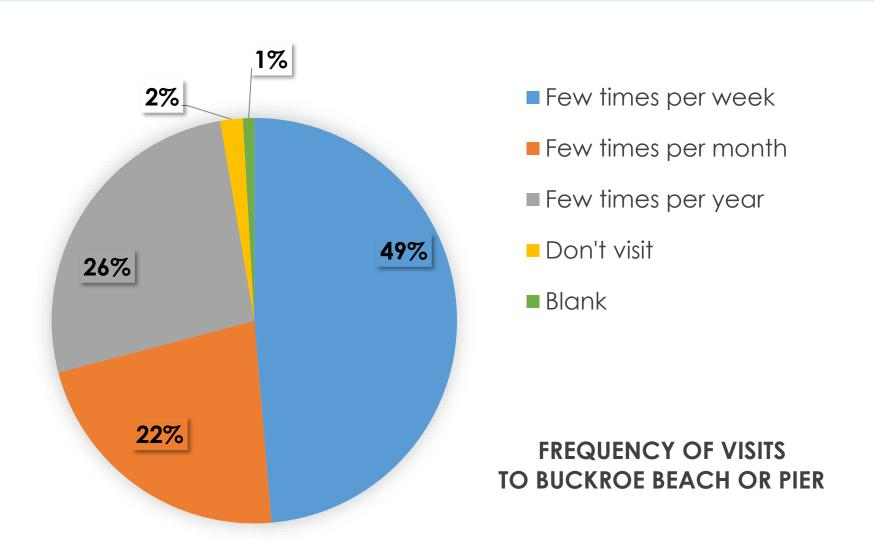
October 28 – November 8: Online Survey (approximately 240 responses)

Also received input via email, the Buckroe Improvement League, and Cantamar & Morningview Associations

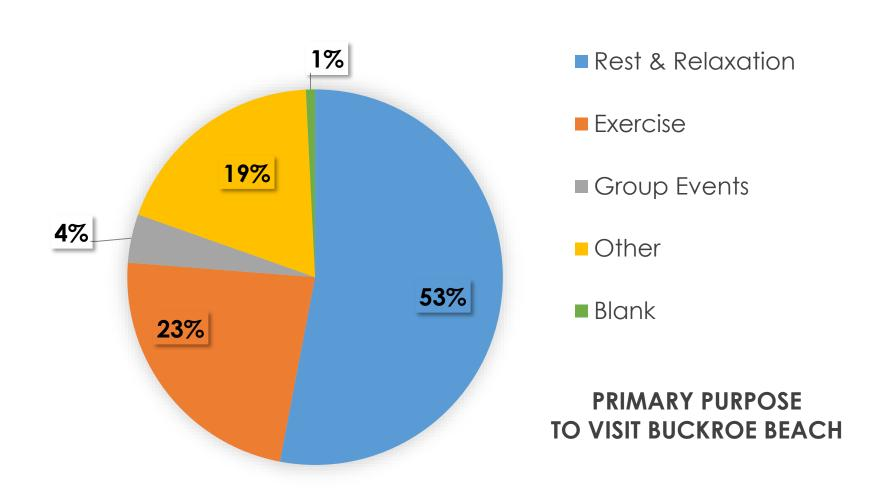
DESIGN: Overall Plan



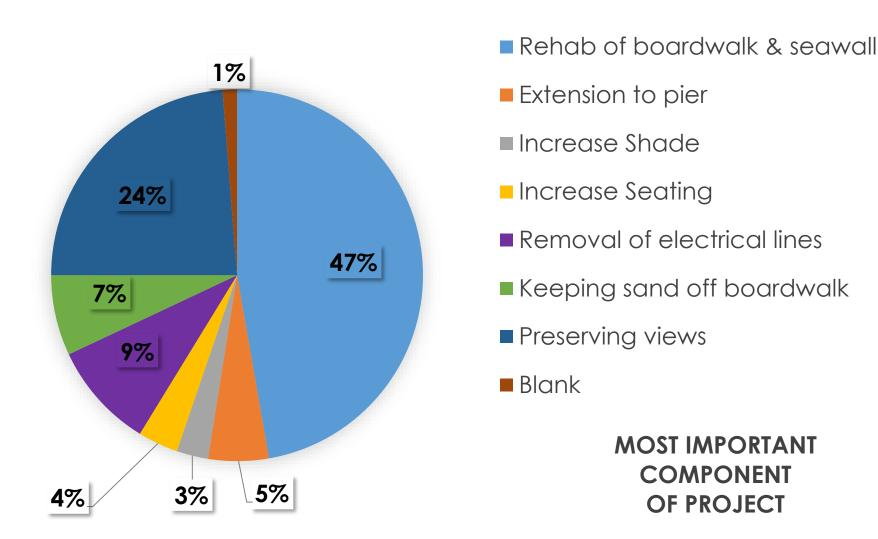
FEEDBACK: Frequency of Visits



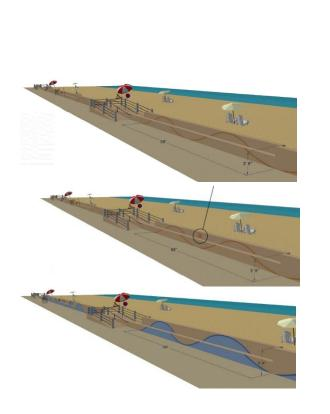
FEEDBACK: Purpose of Visit

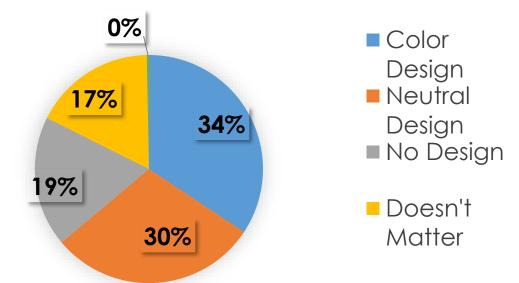


FEEDBACK: Most Important Component



FEEDBACK: Seawall Design – No Consensus





PREFERENCE FOR SEAWALL DESIGN

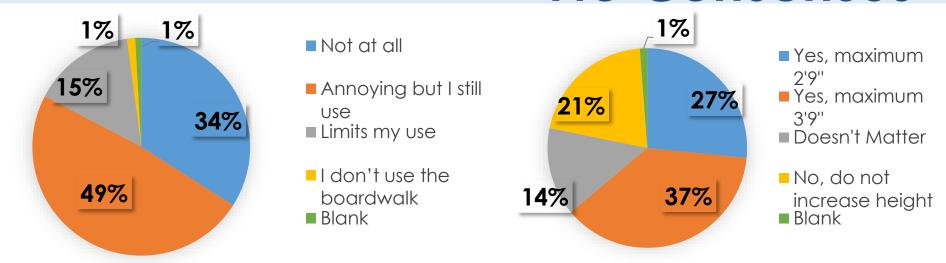
Decorative Seawall Neutral Design

Decorative Seawall
Theme Motif

Decorative Seawall Color Design




FEEDBACK: Seawall Height - No Consensus



HOW DOES SAND IMPACT USE OF THE BOARDWALK?

DO YOU SUPPORT A SEAWALL HEIGHT INCREASE?



FEEDBACK: Northern Section

- Do not add additional trees: preserve the view
- No consensus on repair vs. reconstruction
- 3. Keep and/or add seating opportunities

Propose reconstruction with revision to keep planters in existing locations and not add any additional (total of 17 planters)





Reconstruction Option



Repair Option

FEEDBACK: Buckroe Park Section

- Do not add additional trees: preserve the view
- Support for adding edging along planter beds
- Support for additional seating opportunities
- Some requests to remove pavers and replace with smooth surface (current plan is to preserve pavers to conserve funds)





Repair & Reconstruction Option

FEEDBACK: Extension to Fishing Pier

Participants were asked to rank variables in order of importance for the extension of boardwalk from Point Comfort Avenue to the James T. Wilson Fishing Pier

- 1. Continuous access of the boardwalk to the fishing pier
- 2. Increasing the width of the sidewalk and maintaining the current width of the beach
 - Both achievable through utilizing some of the roadway
- 3. Least important is the possibility to add parking along this segment
 - Several citizens noted they do not want views to be impeded by parked vehicles





FEEDBACK: Amenities

Citizens are most interested in adding:

- 1. Swings
- Shaded seating
- 3. Foot wash stations

Other suggestions Included:

- Unique bike racks and bike repair station
- Drinking fountains
- Art
- Businesses (like ice cream and coffee shops)
- Bathrooms toward the southern end
- Cigarette butt stations
- Dog waste stations
- Safety call boxes









FEEDBACK: General

Summary ~ Additional Citizen Comments for Boardwalk Improvements:

- Boardwalk condo residents do not want trees added which may inhibit views; some would like existing trees removed
- Better markings and signage for bike path
- Accessibility/ADA improvements have general citizen support
- Improve landscaping to round-about areas at Point Comfort and Buckroe Avenues
- Add garbage bins on the beach adjacent to lifeguard stands
- Request a smooth boardwalk surface for cycling and rollerblading (NOTE: current proposal is to keep existing pavers, which are in good condition, in order to reduce costs)
- Better identify steps and crossing points along the seawall
- Include breaks in the seawall for lower seating and access
- Consider future maintenance needs in terms of materials, funding, and staffing to assure longer life span

PRIOR COUNCIL GUIDANCE

- Modify reconstruction option (\$6 million/50 year life)
 - Improve seawall, boardwalk surface, planters, ADA, lighting & plantings
 - Leave seawall at approximately its current height
 - Use neutral design
 - Preserve existing views (no new trees on boardwalk, etc.)
- Extend boardwalk from Point Comfort Avenue to James T.
 Wilson Fishing Pier, without parking spaces
 (\$1.1 million/75 year life)
- Engage landscape design firm with beach experience to assist in selecting amenities
- Update plan to incorporate citizen amenity preferences
 - Swings
 - Shaded seating, etc.
- Shift CIP funding to FY21 to move project forward

NEXT STEPS

Phasing plan for construction
Phase 1: Buckroe Park
Design & permitting
ITB for construction
Contract complete
Phase 2: Construction begins

December 2019
Complete pre-summer 2020
December 2019 – May 2020
June 2020
August 2020
September 2020

Questions?